AGENDA REGULAR DRAINAGE MEETING JANUARY 16, 2019 12:00 P.M.

- 1. Open Meeting
- 2. Approve Agenda
- 3. Approve Minutes January 2, 2019 Regular Drainage Meeting

Documents:

1_2_2019 - DRAINAGE MINUTES.PDF

4. Acknowledge Receipt Of CGA 2019 Rates

Documents:

2019 HIGHLIGHTED RATE SCHEDULE.PDF

- 5. DD 14 Discuss, With Possible Action, Repair Summary For Work Order #170
- DD 22 Discuss, With Possible Action, Investigation Summary For Updates To Work Order #176

Documents:

DD22 SINKHOLE CONFIRMATION 010918.PDF

 DD 26 Lat 4 - Discuss, With Possible Action, Investigation Summary For Updates To Work Order #82

Documents:

DD26 LAT4 INVESTIGATION 010919.PDF

8. DD 38 - Discuss, With Possible Action, 2nd Investigation Summary For Work Order #231

Documents:

6739 - DD38 WO231 (2ND).PDF

9. DD 52 - Discuss, With Possible Action, Attorney Update

Documents:

DD 52 ATTORNEY EMAIL.PDF

10. DD 55-3 Lat 12 - Discuss, With Possible Action, Railroad Updates

Documents:

DD 55-3 LAT 12 RAILROAD EMAIL.PDF

- 11. DD 86 Discuss, With Possible Action, Repair Summary For Work Order #236
- 12. DD 143 Discuss, With Possible Action, Reseeding Invoices

Documents:

DD 143 RESEEDING INVOICES.PDF DD 143 8_22_2018 - DRAINAGE MINUTES.PDF

- 13. DD H-F 1 Discuss, With Possible Action, Repair Summary For Work Order #238
- 14. Other Business
- 15. Adjourn Meeting

REGULAR DRAINAGE MEETING

1/2/2019 - Minutes

1. Open Meeting

Hardin County Board of Supervisors Chairman, BJ Hoffman, opened the meeting. Also present were Supervisors, Lance Granzow and Renee McClellan; Paul Williams with Williams Excavation; Lee Gallentine with Clapsaddle-Garber Associates (CGA); Drainage Clerk, Tina Schlemme.

2. Approve Agenda

McClellan moved, Granzow seconded to approve the agenda as presented. All ayes. Motion carried.

3. Approve Minutes

Granzow moved, McClellan seconded to approve the minutes of the December 19, 2018 regular drainage meeting. All ayes. Motion carried.

4. Approve Claims For Payment

McClellan moved, Granzow seconded to approve the claims for payment with pay date of Friday, January 4, 2019. All ayes. Motion carried.

DD 1 RD CROSSING D35 ENG SVCS TO 12/21 DD 124 WO 225 LANDOWNERS MTG, ENG SVCS TO 12/13 DD 14 WO 170 ADDL BLOWOUT REPAIR DD 143 WO 167 ENG SVCS FOR COMPL HRG 11/23-12/7 DD 148 WO 211 INVESTIGATION 9/14-12/13 DD 148 WO 227 BLOWOUT ENG SVCS TO 12/21 DD 25 WO 226 REPAIR DD 34 OPEN DITCH CURTAIN WALL ENG SVCS 11/23-12/28 DD 34 WO 212 BLOWOUT ENG SVCS 8/3-12/28 DD 41 WO 194 INVESTIGATION 6/1-12/13 DD 52 LEGAL OPINION/PETITION RE TREES DD 55-3 LAT 9 COMPL HRG ENG SVCS 10/26-12/28 DD 55-3 LAT 9 DMGS 2017 CORN; 2018 BEANS DD 55-3 LAT 9 FINAL PAY EST DD 55-3 LAT 9 WO 113 POSTAGE DD 55-3 LAT 9A FINAL PAY EST DD 55-3 LAT 9A FINAL PAY EST	Clapsaddle-Garber Assoc Clapsaddle-Garber Assoc Williams Excavation LLC Clapsaddle-Garber Assoc Clapsaddle-Garber Assoc Clapsaddle-Garber Assoc Williams Excavation LLC Clapsaddle-Garber Assoc Clapsaddle-Garber Assoc Clapsaddle-Garber Assoc Clapsaddle-Garber Assoc Clapsaddle-Garber Assoc Curt Bunte Hands On Excavating LLC. Hardin County Auditor Clapsaddle-Garber Assoc Hands On Excavating LLC. Chad Ritland Perry Ritland	\$\$\$\$\$\$\$\$\$\$\$\$\$\$\$	2,373.45 163.00 2,616.80 679.75 1,166.45 2,545.40 8,513.86 320.20 289.00 930.30 397.00 256.00 4,892.47 24,118.76 224.20 146.00 5,600.44 968.69 968.70
DD 55-3 LAT 9A WO 113 DMG CLAIM (1/2)	Chad Ritland	Ŧ	968.69

- 5. DD 34 Discuss, With Possible Action, Updates To Work Order #212 And Invoice For Repair Work Schlemme presented a letter from landowner, Robert Lee, asking for reimbursement of a Sheldahl invoice in the amount of \$115.00. It was discussed that the reason a contractor was not hired away was due to landowners, including Robert Lee, stating at the landowner's meeting they wanted Hall Excavating to complete the job. Hall Excavating has not completed any work due to them not submitting all necessary insurance documents. It was also discussed that Mr. Lee was made aware at that landowner's meeting why we couldn't hire Sheldahl Brothers as they are not insured. McClellan moved, Hoffman seconded to deny the request for reimbursement and for Schlemme to submit a letter stating the reasons to Mr. Lee, including the procedures on how to become landowner trustees for that district. All ayes. Motion carried.
- DD 52 Approve Petition To Expand Right Of Way Schlemme stated she has not received the petition from Attorney, Mike Richards. The Trustees agreed no action was necessary.

- 7. DD 131 Approve Reclassification Reports And Set Hearing Date McClellan moved, Granzow seconded to approve the reclassification report for main and classification report for laterals and to set the hearing date as Wednesday, March 6, 2019 at 12:00 noon in the large conference room of the courthouse. Schlemme is to schedule the regular drainage meeting at this time also. All ayes. Motion carried.
- 8. DD 148 Discuss, With Possible Action, Landowner Letter Schlemme presented a letter from landowner, Kenneth Smith, regarding concerns he has with the upcoming hearing. The Trustees agreed to discuss these concerns at the hearing on January 16, 2019.
- 9. DD 167 Approve Engineer's Report On Repairs Or Improvements And Set Hearing Date Granzow moved, McClellan seconded to approve the engineer's report on repairs or improvements dated December 28, 2018 and to set the hearing date as Wednesday, March 6, 2019 at 1:00 pm in the large conference room of the courthouse. All ayes. Motion carried.
- 10. Discuss, With Possible Action, Drainage Clerk Agreement

Schlemme stated she was ready to move forward with her new position in the Auditor's Office and asked the Trustees how they were going to move forward with hiring a new drainage clerk. The Trustees agreed the position was in the control of the Auditor yet and was for her to hire. They suggested the Auditor hiring a full time drainage clerk and Schlemme to write a complete job description.

11. Other Business

DD 55-3 Lat 12 - Williams stated he was ready to move forward with the project with the railroad, but would like something in writing from the railroad stated they were aware of the project and were okay with him completing the work. It was discussed that Schlemme had mailed a notice of construction to the railroad, but no response was received. The Trustees agreed for Schlemme to contact the railroad for acknowledgement of the project. Williams added Schlemme may want to contact the landowner/requestor to notify them of the delay.

DD 55-3 Lat 9 - Gallentine stated he had sent an email the previous week regarding updated with Work Order #224. The tile seemed plugged with roots and he questioned if he was authorized to jet clean under 280th Street. The Trustees agreed to hold a landowners meeting to obtain their input. They agreed to hold the meeting on Wednesday, January 23, 2019 at 12:00 noon in the large conference room of the courthouse. Schlemme is to schedule the regular drainage meeting at that time also.

12. Adjourn Meeting

Granzow moved, McClellan seconded to adjourn the meeting. All ayes. Motion carried.



Hourly Rate Schedule Clapsaddle-Garber Associates, Inc.

The following hourly rates shall be effective through December 31, 2019.

Partner\$198.00	Sr. Professional Land Surveyor\$117.00
Principal\$153.00	Professional Land Surveyor\$97.00
Sr. Project Manager\$135.00	Sr. Lead Surveyor\$91.00
Project Manager\$113.00	Lead Surveyor\$71.00
Sr. Project Engineer\$103.00	Survey Tech\$56.00
Project Engineer\$98.00	Summer Intern\$45.00
Sr. Design Engineer\$89.00	
Design Engineer\$79.00	Survey Crew (One Person)\$76.50
	Survey Crew (Two Person)\$122.00
Sr. Design Tech\$72.00	
Design Tech\$66.00	Construction Project Manager\$87.00
Sr. CADD Tech \$66.00	Sr. Construction Tech\$66.00
CADD Tech\$57.00	Construction Tech\$56.00
	Lab Manager\$73.00
Planner, Project Manager\$107.00	
Aviation Specialist\$87.00	Sr. Administrative Assistant\$60.00
ROW Agent\$80.00	Administrative Assistant\$55.00

<u>Expenses</u>: In addition to the above hourly labor rates, expenses shall be reimbursed in accordance with the following. Vehicle mileage shall be reimbursed at \$0.65 per mile for automobiles/light trucks and \$1.00 per mile for survey equipment vehicles. ATV's shall be reimbursed at \$55 per day, Total Station/GPS survey equipment shall be reimbursed at \$25 per hour and office CAD equipment at \$5 per hour. All other expenses incurred in connection with the services provided shall be reimbursed at the rate of the actual costs incurred.

Drainage District:

22

Investigation Summary:

- Landowner in SE¼ NE¼ of Section 19, Township 88 North, Range 22 West reported a sinkhole in an area believed to be near the Drainage District 22 Supplemental Main Tile.
- CGA visually searched the area and found a 4' x 5' sinkhole at approximately 500' south of Junction Manhole #2 and across the road from house at #19414 C Avenue.
- The cause of the sinkhole was not visibly evident, as no tile was visible in said sinkhole. CGA confirmed the location is above the Supplemental Main Tile. It is most likely due to failure of the pipe or joint in the Supplemental Main Tile.

Contractor Time and Materials (spent while CGA was on-site):

None, as only visual observation was performed.

Additional Actions Recommended:

CGA confirmed the sinkhole/blowout is in an area that is under contract to get replaced by Gehrke, Inc. Submittals for the project have been reviewed and Gehrke plans to commence construction in the spring once weather and field conditions are suitable.

Therefore, it is recommended to do nothing to repair the sinkhole at this time. The contracted pipe replacement will alleviate the problem.



CONSTRUCTION ENGINEERING OBSERVATION REPORT	DATE: 12/14/18		
PROJECT NUMBER:	DAYS OF WEEK: SMTWTF		
COUNTY, ROUTE, ROAD:	- SHEET NO OF		
LOCATION:	- · ·		
	-		
DESCRIPTION OF WORK AND MATERIAL USED FO	OR EACH OPERATION, INCLUDING CONTRACTOR/S		
NAME, ITEM NO. AND LOCATION Survey, CAL	m, 35°, 6" FROST, MELTING SNOG		
(USED JOB 5055 DD 26)			
	OF C AVE, 25 + INTO CORN STUBBEL		
FIRLO, Hore Across From Farm House			
	Butom of Hore. Snows BE NEW TILE		
MAKING SINK HOLE, NO PRIMOTE TILE COMMECTION	IS SHOWN ON DATA COLLECTOR IN AREA OF SINK H		
-			
	· · ·		
506' 21			
	La Louse		
	5.		
SINK 7			
Hare			
	Envir		
Ŷ			
	•		
· · · · · ·			
-			
I Certify that the work described in this report was incorpora			
Observer's Signature:	_ Date Prepared:/12/14/18		
Reviewed by: Heather ann Thomas	Rngineer		
	Date Reviewed 12/20/18		

Users\Ryken Standard Forms and Procedures\Company Forms\Construction Engineering Observation Report (1)

.


-

.

.

.





Dr Begin Date: 6/13/2018 Status: Contractor Description: DD 22 Com repair of ho	Drainage Districts \DD 22 (51045) WO00000176	(1045)		
	6/13/2018 Contractor - Contractor On Site or To Do Work DD 22 Combined WO 176 & WO 192 project into one. Tile repair of repair of hole in Silvest land.	ork ct into one. Tile repair of 30" tile on east side of C Ave and	e and	Requested By: Randy Silvest / Jim Vierkandt Email: Randy (641) 640-0171 Phone: (515) 689-4737 Landowner: Lee Anderson GIS # 88-22-20-300-003 Sec-Twp-Rge: 20-88-22
	G	Expenses:		Contract/Estimate:
Date ExpenseCode	Vendor	Description	Amount	Description Amount
6/25/2018 Engineering	Clapsaddle-Garber Assoc	DD 22 WO 192 ENG SVCS 5/9-6/15	\$1,111.80	
7/23/2018 Engineering	Clapsaddle-Garber Assoc	DD 22 ENG SVCS 5/19-6/16/18	\$2,367.00	
7/23/2018 Legal	The Davis Brown Law Firm	DD 22 LEGAL REVIEW PROJ DOCS	\$1,732.50	
8/24/2018 Engineering	Clapsaddle-Garber Assoc	DD 22 ENG SVCS 6/16-7/21/18	\$4,072.50	
9/24/2018 Engineering	Clapsaddle-Garber Assoc	DD 22 Eng Svcs 7/21-8/18/18	\$3,691.46	
10/8/2018 Engineering	Clapsaddle-Garber Assoc	DD 22 ENG SVCS 8/18-9/15/18	\$1,014.16	
		Total:	\$13,989.42	
		Notes:		
6/13/18 Attny to get back by Friday with legal of	Note 6/13/18 Attny to get back by Friday with legal opinion on contract docs. Heather stated bid	:t docs. Heather stated bid letting will not happen as soon	as planned due to delay	letting will not happen as soon as planned due to delay. Now set for July 25, 2018. Once attny ok's docs, Thomas will submit
6/27/18- Thomas unable	to attend mtg so plans & specs were rea	plains expects to approve and set but returns date. 6/27/18- Thomas unable to attend mtg so plans & specs were ready but not formally submitted. BOS ok to approve plans next mtg but set bid letting for 7/25/18 at 8:30 am in the large conference room.	next mtg but set bid letti	ng for 7/25/18 at 8:30 am in the large conference room.
7/11-BOS approve plans a	7/11-BOS approve plans and specs for proj scheduled to let on 7/25.	15. 		
7/25-Gehrke appears to t	be low bidder. (See Minutes in TCM for b			
8/8-Greg Hansen called regestimated cost of \$12,633.	8/8-Greg Hansen called regarding status of project. Explained using concrete pipe with rock estimated cost of \$12,633.		Explained limits of repla	bedding. Gehrke awarded bid. Explained limits of replacement from Option 1 which include approx 7,700 feet. Stated his
8/8/18-Trustees agreed to	to continue with rock bedding on entire p	8/8/18-Trustees agreed to continue with rock bedding on entire project due to the municipal installation method being used.	d.	
8/10/18-Mailed Notice of	f Construction letters to Lee Anderson, R.	8/10/18-Mailed Notice of Construction letters to Lee Anderson, Randy Silvest, Marvin Krause and Greg Hanson.		
8/10/18-Emailed landowi	mers regarding the updates to the proj u	8/10/18-Emailed landowners regarding the updates to the proj using all rock bedding and how the Trustees will pursue which installation method to use going fwd.	ich installation method t	o use going fwd.
9/5/18- Gallentine relaye	9/5/18- Gallentine relayed a message from Heather Thomas stating that Gehrke's best case	9/5/18- Gallentine relayed a message from Heather Thomas stating that Gehrke's best case scenario would be to do spot repairs in early October and b comments then they will do all the project in the spring Gallentine added that this message was received before the large amount of rain has occurred.	epairs in early October a amount of rain has occu	scenario would be to do spot repairs in early October and begin the replacement in mid November. If weather does not was rereived before the large amount of rain has occurred.
9/11/18-Randy Silvest cal	led concerned why they are connecting	the old tile to the new. "This will result in worse drainage	for him." He also wante	9/11/18-Randy Silvest called concerned why they are connecting the old tile to the new. "This will result in worse drainage for him." He also wanted to know why they didn't CCTV north of him to check on the condition of
that tile. He also asked w	then the 100' easement came into existen	that tile. He also asked when the 100° easement came into existence. He did not want a irrustee calling nim back.	if they are able to start	that tile. He also asked when the 100' easement came into existence. He did not want a Trustee calling nim back.
10/23/18-Heatner updato They have been submittii	ed that benrikes will walk to see what uning shop drawings/submittals and hope t	e weather does in the next rout weeks before determining o have all those documents taken care of so if weather co	operates, they would be	10/23/18-Reather updated that Gentres will wait to see what the weather does in the rest rout weather does not the weather does in the rest rout weather does not the second does of the second does not the second does of a difficient they would be able to mobilize on a short turn-around (48-72 hours). As I get additional
updates from Gehrke, I'll pass them along.	pass them along.			
12/4/18-Randy Silvest we	as in and said there is another blowout in	n the new parallel tile on the west side of the road across	trom Marvin Krause's. T	12/4/18-Randy Silvest was in and said there is another blowout in the new parallel tile on the west side of the road across from Marvin Krause's. This tile will be replaced with the new project, but he wanted us to know.

Drainage District:

#26 Lateral 4

Investigation Summary:

- Tenant in SW¼ NW¼ Section 20, Township 88 North, Range 22 West reported wet spot in field and stated he had been farming for 25 years and the reported wet area had not been a problem spot until the 2010/2011 project when the Supplemental Lateral 4 tile was constructed.
- CGA visually searched area and found a wet spot with standing beans that measured approximately 0.3 acres. The location is just west of the Supplemental Lateral 4 tile that was installed, as shown on the attached map.
- CGA searched as-built files from the Supplemental Lateral 4 tile and found that no private tile was recorded or connected to the Supplemental Lateral 4 tile in this area at the time of construction.
- CGA reviewed historical photos of this area from 1971-2017 (attached) and noted that the wet spot first appeared on aerial photography in the spring of 2016. It also appeared in aerial photos from 2017 and was visually confirmed in the field in 2018. No observable wet spots were there in prior years including the reviewed 2013, 2014, and 2015 aerials.
- On-site visual inspection, reviewing historical aerials, and reviewing as-built information was unable to determine the cause for the wet spot; however, confirmed its presence.
- CGA considers it a possibility that a private tile didn't get hooked up during the 2011 project. Aerial photography doesn't show any resulting wet spots until a few years later which we would typically expect to show up sooner after construction. Tile witching is not conclusive investigation and has been known to have false positive readings in areas where water may have established subsurface drainage paths without tile; however, CGA field staff did indicate crossing witching wires at the northwest edge of the wet spot.

Contractor Time and Materials (spent while CGA was on-site):

None, as only visual observation was performed.

Additional Actions Recommended:

We recommend sharing these findings with the landowner / tenant and asking if they have any knowledge of a private tile in this area. If they do, we recommend that the private tile be connected to the Supplemental Lateral 4 tile.

If landowners have no knowledge of private tile in the area, we recommend the District Trustees' consider the following options:

-Excavate said wet spot to identify source of water and connect private tile, if found. If no private tile is found, it may be possible that the surface was not put back to pre-construction topography and there could be a hump trapping surface water from draining to the area directly or nearly above the original tile. Pre-construction subsurface drainage patterns were disrupted and may not have reestablished themselves.

-Continue to monitor the area to see if the wet spot persists next year or the site begins to form subsurface drainage paths that may have been disturbed / interrupted by construction.



CONSTRUCTION ENGINEERING OBSERVATION REPORT	DATE:	12/14/18
PROJECT NUMBER:	DAYS OF WEEK:	SMTWTES
COUNTY, ROUTE, ROAD:	SHEET NO.	OF
LOCATION: E. OF House #19414 ON C AVE.	SUNNY, CALM, 38°,	MELTING SNOW, FROZEN 55 0026" dirt.

DESCRIPTION OF WORK AND MATERIAL USED FOR EACH OPERATION, INCLUDING CONTRACTOR/SUE NAME, ITEM NO. AND LOCATION

× × ×	
WIRE WITCH THE POSSIBLE	
	X
	×
Mar -	· · · · · · · · · · · · · · · · · · ·
	· · · · · · · · · · · · · · · · · · ·
STANDING	
BEANS	·/
SHOTS 7000-70012 40965	
Top PE	5
	40408 Top 18" YCp
	/
	/
· · · · · · · · · · · · · · · · · · ·	
SHOT WET AREA WITH STANDING BEANS,	
# 70000-70012, WET AREA IS WEST	
OF BOTH NEW + OLD MAINS, NO	Hill
RIVATE THE CONNECTIONS SHOWN IN JOB.	/ <u> </u>
USED 2 WIRE WITCH TO LOCATE POSSIBLE	
THE IN NW COR OF WET Spot.	
· · · · · · · · · · · · · · · · · · ·	
I Certify that the work described in this report was incorporated into t	his contract unless otherwise noted.
	repared: 12/14/18
Reviewed by: Heather and Thomas X Eng	16/14/16
	Date Reviewed 12/24/18

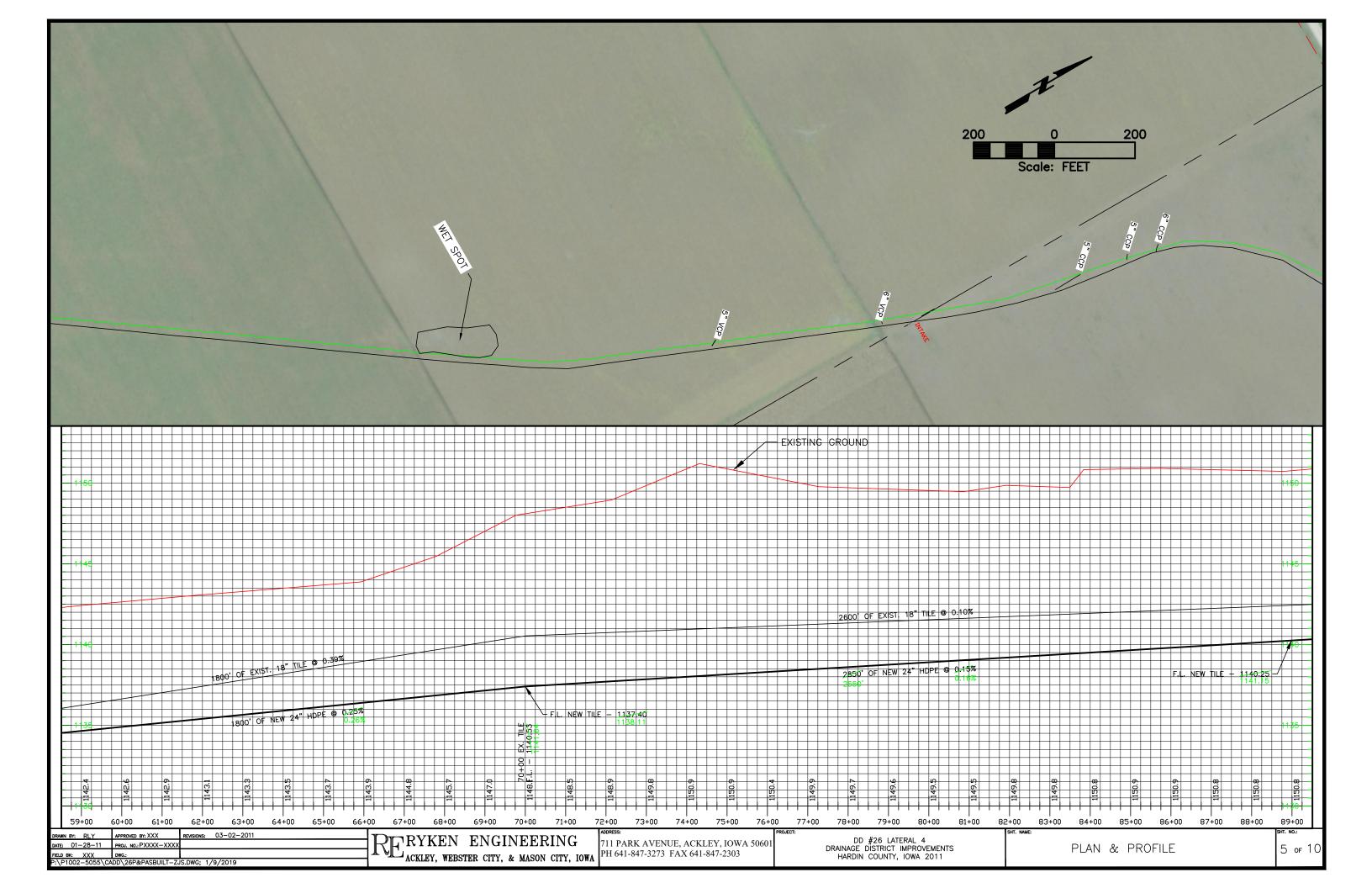
Users\Ryken Standard Forms and Procedures\Company Forms\Construction Engineering Observation Report (1)

















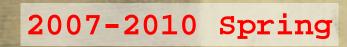






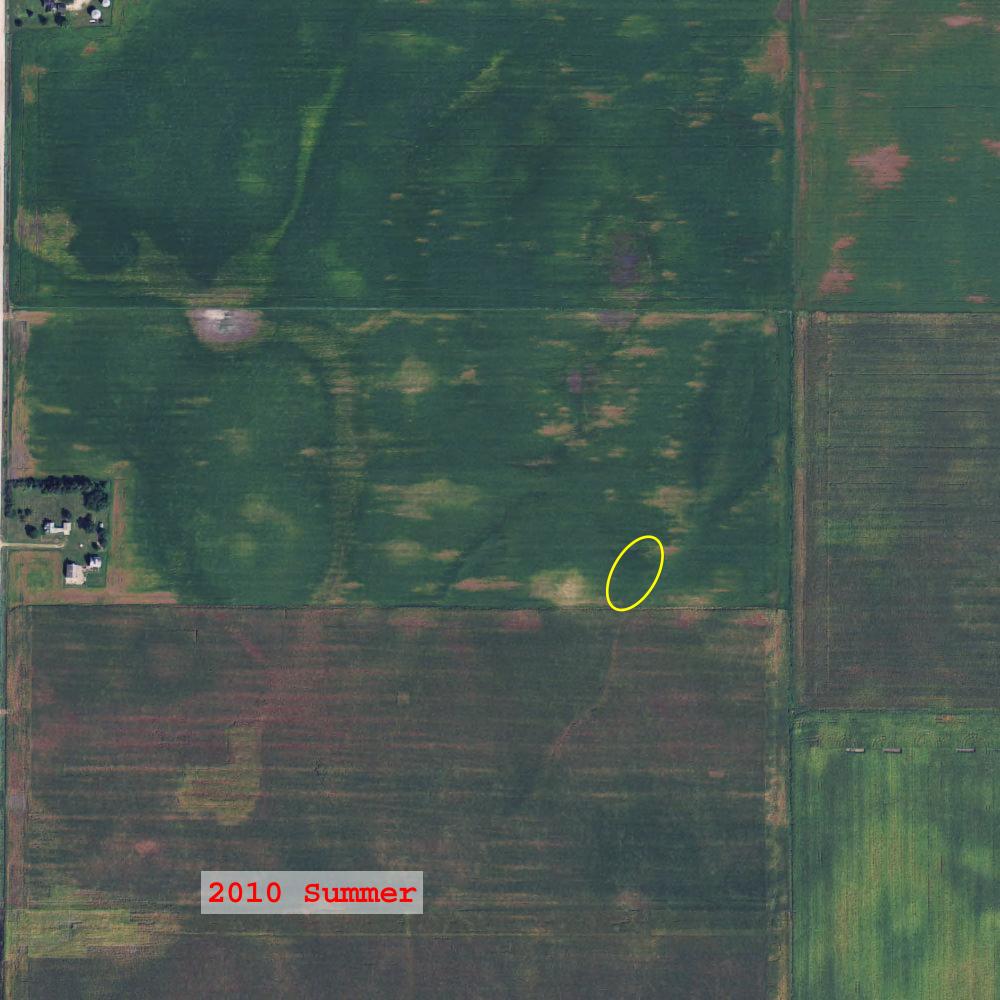








































Sec-Twp-Rge: 20-88-22



Hardin County Drainage

Drainage Districts \DD 26 (51049)\DD 26 Lat 4 (51050) WO00000082

Begin Date:	5/27/2015	Requested By:	Randy Silvest / Jim Vierkandt
Status:	On Hold - On Hold	Email:	Randy (641) 640-0171
Description:	Tile problem on 190th between C & D Avenues. Paul would also like to look at the option of extending the	Phone:	(515) 689-4737
•2	old tile out from the manholes. (Combined with original WO81 also.)	Landowner:	Lee Anderson
		GIS #	88-22-20-300-003

Expenses:				Contract/Estimation	ate:		
Date	ExpenseCode	Vendor	Description		Amount	Description	Amount
8/7/2015	Engineering	Ryken Engineering Co	8/7/2015 DD 26 LAT 4 ENGINEERING		\$1,146.25		
8/7/2015	Engineering	Ryken Engineering Co	8/7/2015 DD 26 LAT 4 ENGINEER		\$465.00		
				Total:	\$1,611.25		

Notes:

Note

6/3/15-BOS approve to CCTV as fall project when crops are out. Tina to contact Paul of decision.

BOS agreed to follow up when Don Etler's investigation is complete. A landowner information meeting will be held at that time to discuss both items. This is considered an improvement & trustees want landowner input... 6/4/15-Tina spoke with Paul. Ok with waiting until fall.

7/2/15-Working on engineers report.

7/29/2015-Landowners request to install perm access pts for future CCTV inspections & maintenance. Engineers opinion that this would be considered a repair and not an improvement. A 24" intake is adequate to CCTV equip to access. If Trustees want, CCTV could be performed between structures 1 & 2. Summary shows 2 different methods. #1 estimated at \$1,000-\$2,000. #2 estimated at \$4,000-\$5,000. If manholes installed, estimated at \$8,000-\$10,000.

8/5/15-BOS agree to table any actions until discussed with landowners during their information meeting and once Don Etler's investigation report is done.

12/9/15-BOS approve Williams Excavation & Howe Sanitation to CCTV while out in the area for DD 22. Etlers prelim opinion to wait and see if new tile will be installed. Paul concerned that this could take years while he has poor drainage. Etler to examine Ryken Engineer Report and will notify Trustees of final opinion.

10/11/17-BOS set landowner meeting for 10/25/17 at 1:00 pm.

6/10/15-BOS approve Ryken to prepare engineers report for improvements to re-connect old tile from manholes along 190th. The report will be discussed at Don Etler's information meeting. The BOS also asks Lee to seek legal advice re: installing manholes every 2000' also requested by Peterson, to see if should handle as repair or improvement and how to proceed. Lee also to prepare cost estimated to install these manholes.

12/15/15-Etler submitted recommendation.

12/23/15-BOS accepted report. No action taken.

8/8/18-Paul Peterson requested proj be put on hold. Thomas stated that calculations have been performed but no formal report. Est'd approx \$1,200 has been charged but not billed & to complete the report would cost add'I \$3,000. Tile is flowing and working. BOS agree to place proj on hold & not do report until landowners request.

12/4/18-Randy Silvest stated east of the hill (east of Marvin Krause's place GIS 882220100005), there has been a wet spot. He's been farming it for 25 years and never had a problem until the 2010/2011 project. He would like it looked at.

Drainage District:

#38 Lat 4

Investigation Summary:

- Per previous investigation summary, excavated on north side of 120th Street and found VCP Lateral 4 tile (cracked by still round). Worked upstream, excavating Lateral 4 tile at regular intervals to determine cause of standing water.
- Found varying levels (1" to 11") of sand/silt spread over 660'± of the 12" VCP Lateral tile. Also found 10'± diameter sinkhole/blowout at upstream limits of investigation (see attached investigation maps for details)

Contractor Time and Materials (spent while CGA was on-site):

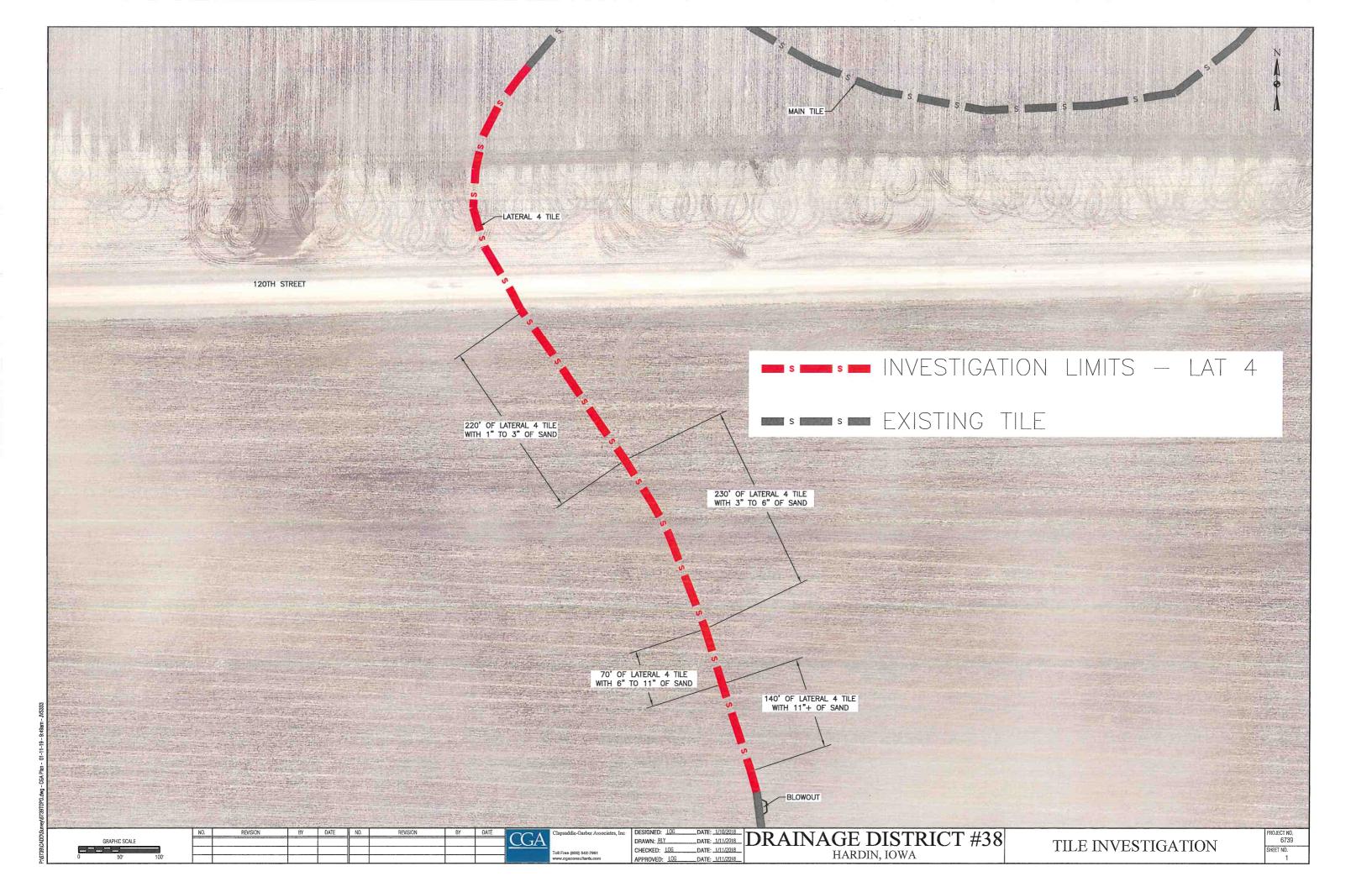
- 5½ hrs of Mini Excavator
- 16½ hrs of Laborer

Additional Actions Recommended:

It appears that the sand/silt in the tile is restricting drainage and has been caused by the sinkhole/blowout. However, the cause of the sinkhole cannot be determined until the tile is dewatered. Therefore, CGA recommends the following:

- Jet/vac clean 660'± of the Lateral 4 tile to remove the sand/silt and allow dewatering of the tile.
- After dewatering, excavate at the sinkhole/blowout to determine the necessary tile repair.
- Since the amount of time required for jet/vac cleaning cannot be estimated before doing the work and since the cause of the sinkhole/blowout is unknown, CGA cannot estimate a total construction cost. However, it is our opinion that the total construction cost would be under \$50,000 which is low enough that neither a hearing nor an engineer's report would be required.








Drainage Work Order Request For Repair Hardin County

Approved:		Date:				
For Office Use Only						
		Fax (641) 939-8245				
		Eldora, IA 50627 Phone (641) 939-8111				
		1215 Edgington Ave, Suite 1				
		Attn: Drainage Clerk				
Please reference work	corder # and send statement for services to:	Hardin County Auditor's Office				
Repaired By:		Date:				
Repair labor, material	s and equipment:					
·	except 15 acres under water. Would love to hav & could have a contractor out there in 2 days. P	e it fixed right away to finish harvesting				
Description:	DD 38 Lat 4 - Water standing SW of hog building					
Landowner (if different):						
Contact Email:						
Contact Phone:	(641) 780-1423					
Requested By:	Justin Huebner					
Location/GIS:	89-22-15-200-004					
Sec-Twp-Rge:	<u>15-89-22</u> Qtr Sec: NE					
Drainage District:	Drainage Districts \DD 38 (51063)					
Work Order #:	W00000231					
Date:	10/29/2018					




CONSTRUCTION ENGINEERING OBSERVATION REPORT		DATE:	1/3/19
PROJECT NUMBER: COUNTY, ROUTE, ROAD:	6739 DD.38 H.	DAYS OF WEEK:	S M T W F S


DESCRIPTION OF WORK AND MATERIAL USED FOR EACH OPERATION, INCLUDING CONTRACTOR/SUB NAME, ITEM NO. AND LOCATION Seamer. 30°, Write From S.

ATM ST. Joa 12074 ARM NTAKE ARA 800 AREA 5 CATIN CARS AL STREAM LAUREO The WITH 11" OF SAND town -OUT HOUR. STREA SHADE PU NEED 9000 ME .02 Good 3003. FOUR IN Cor 620 SHOT TIG Hoy 12" CLAY WITH 2" SAND IN INT INSID SHOT 1202 + 0508 INSO. 2025 ALL WITH 11"SAND IN 12" CLAY TILE. 5 2024 2026-2030 ENE PICK UP BASE 4:00 LEFT To

I Certify that the work described in this report was incorporated into this contract un	nless otherwise noted.
Observer's Signature: Date Prepared:	1.3/19
Reviewed by:	
	Date Reviewed


Users\Ryken Standard Forms and Procedures\Company Forms\Construction Engineering Observation Report (1)







RIPPING 12" FROST








W S. FIRLD FROM 120 FW TILR














6739 DD38 1-3-19RB

2000, 3655831.044, 4939977.481, 1166.796, CPT 3/41R 2001, 3655773.357, 4939934.515, 1167.281, FNL WCP S 2002, 3655807.209, 4939937.076, 1167.245, SCF READING 2003, 3656090.160, 4940840.846, 1156.333, GS TILELOCATE@MAIN 2004, 3656072.438, 4940826.525, 1156.414, GS TILELOCATE 2005, 3656041.894, 4940804.165, 1156.847, GS TILELOCATE 2006, 3656004.415, 4940785.067, 1157.481, GS TILELOCATE 2007, 3655962.962, 4940775.742, 1157.278, GS TILELOCATE 2009, 3655866.975, 4940775.742, 1157.278, GS TILELOCATE 2009, 3655866.975, 4940787.452, 1157.307, GS TILELOCATE 2010, 3655840.342, 4940803.711, 1159.142, SH TILELOCATE 2011, 3655811.909, 4940820.882, 1156.982, GS TILELOCATE 2012, 3655790.708, 4940831.808, 1156.982, GS TILELOCATE 2013, 3655786.618, 4940835.341, 1157.045, GS INSP HOLE 2014, 3655742.669, 4940850.841, 1155.1045, GS TILELOCATE 2015, 3655730.602, 4940873.274, 1155.510, GS TILELOCATE 2016, 3655702.016, 4940887.374, 1155.1045, GS INSP HOLE 2017, 3655652.131, 4940928.386, 1155.129, GS TILELOCATE 2018, 3655647.324, 4940931.524, 1155.074, GS INSP HOLE 3"SAND 2019, 3655602.632, 4940963.295, 1155.074, GS INSP HOLE 3"SAND 2020, 3655548.606, 4940997.529, 1155.074, GS INSP HOLE 3"SAND 2020, 3655548.606, 4940997.529, 1155.074, GS INSP HOLE 3"SAND 2023, 3655513.545, 4941016.766, 1155.662, GS TILELOCATE 2021, 3655513.342, 4941064.224, 1156.071, GS INSP HOLE 6"SAND 2023, 3655325.390, 4941085.603, 1156.532, GS INSP HOLE 11"SAND 2024, 3655217.473, 4941121.404, 1157.609, GS INSP HOLE 11"SAND 2024, 3655192.086, 4941128.500, 1157.649, GS INSP HOLE 11"SAND 2025, 3655192.086, 4941128.500, 1157.649, GS INSP HOLE 11"SAND 2026, 3655183.664, 4941131.894, 1157.154, GS EDGE BLOWOUT 2027, 3655167.471, 4941141.329, 1157.700, GS EDGE BLOWOUT
2027,3655179.597,4941140.587,1157.555,GS EDGE BLOWOUT
2032,3654635.061,4941600.364,1159.097,FNL EW@SWALE

Tina Schlemme

davisbrownlaw.com>
d

Hi Tina,

I apologize for the delay in getting back to you and hope you enjoyed the holidays.

Mike and I were discussing the petition and thought it might be better to file the petition in district court instead of with the board of adjusters. We thought that would be better than filing a petition with the board of adjusters in behalf of the board of adjusters. Since we already have a draft of the petition ready, it wouldn't take long for us to prepare it to be filed in district court instead. We just wanted your thoughts before proceedings with that route.

Let us know what you think.

Thanks!

Daniela

From: Tina Schlemme <TSchlemme@hardincountyia.gov>
Sent: Thursday, December 20, 2018 9:40 AM
To: Richards, Mike C. <MikeRichards@davisbrownlaw.com>
Cc: Talmadge, Daniela <DanielaTalmadge@davisbrownlaw.com>; Lee Gallentine <LGallentine@cgaconsultants.com>
Subject: [Ext] RE: Petition

Good morning Mike! Could you please provide assistance on what the next steps should be to proceed with this matter?

Thanks for your help! Tina



From: Tina Schlemme

Sent: Thursday, December 06, 2018 7:53 AM
To: 'Richards, Mike C.' <<u>MikeRichards@davisbrownlaw.com</u>>
Cc: Talmadge, Daniela <<u>DanielaTalmadge@davisbrownlaw.com</u>>; Lee Gallentine <<u>LGallentine@cgaconsultants.com</u>>
Subject: RE: Petition

Good afternoon Mike! The short answer to your questions is that the Trustees have not needed to file a petition themselves nor have the districts required bonds per 468.9. Please let us know the next steps that should be taken.

Thanks! Tina



From: Richards, Mike C. <<u>MikeRichards@davisbrownlaw.com</u>>
Sent: Monday, December 03, 2018 4:18 PM
To: Tina Schlemme <<u>TSchlemme@hardincountyia.gov</u>>
Cc: Talmadge, Daniela <<u>DanielaTalmadge@davisbrownlaw.com</u>>; Lee Gallentine <<u>LGallentine@cgaconsultants.com</u>>
Subject: Petition

Tina,

Thank you for your patience on this matter. See attached – there are still a few things to sort out that can be summarized in two main questions:

- 1. In the past, when expanding the right of way of the tiles, how has the district handled the bond requirements set forth in 468.9? Is it ever waived by the Auditor?
- 2. Technically the code reads that two landowners need to file petitions to establish drainage district right of ways. Has the district ever, in the past, had the Trustees themselves file for a petition under 468.139, because that code section says the board can do it.

Thanks, Mike.



Michael C. Richards | Shareholder | 515-288-2500 | <u>www.davisbrownlaw.com</u> The Davis Brown Tower | 215 10th Street, Suite 1300 | Des Moines, IA 50309

The Davis Brown Law Firm is committed to providing Exceptional Client Service. For a review of the supporting principles, go to <u>www.davisbrownlaw.com/exceptional</u>.

This email message is for the sole use of the intended recipient(s) and may contain confidential and privileged information. Any unauthorized review, use, disclosure or distribution is prohibited. If you are not the intended recipient, please contact the sender by reply E-mail and destroy all copies of the original message.

HEALTHCARE PRIVACY STATEMENT: This message may contain protected health information that is strictly confidential. If you have received this email, you are required to maintain the security and confidentiality of the information and may not disclose it without written consent from the patient or as otherwise permitted by law. Unauthorized disclosure may be subject to federal and state penalties.

Tina Schlemme

From:	Norma J. Reynolds <njreynolds@up.com></njreynolds@up.com>
Sent:	Monday, January 07, 2019 10:26 AM
То:	Tina Schlemme
Cc:	Gregory A. Brigham
Subject:	RE: Folder No. 3141-19 Proposed Repair of Drainage Tile - Mason City Sub, M.P. 128.84 - Radcliff, Iowa

Good morning, Tina:

Thank you for reaching out to Union Pacific Railroad regarding the tile repairs for Hardin County. Please note that normally our online application is required for all requests. However, as the County has reached out to us on this project already, in good faith, I went ahead and created a Folder Number for you to keep the process moving forward. Please reference Folder No. 3141-19 on correspondence moving forward, so that we can quickly identify and respond to any questions or concerns that arise.

At your earliest convenience, please provide "as builts" of the existing facilities and any new drawings or engineering plans for what is being proposed. The same will be reviewed by our engineers.

Lastly, please provide any existing agreements, or even correspondence from around the time the facilities were first installed. This could also aid us greatly in the review.

My direct line is below if you would like to talk through what we are seeking, in more detail.

Respectfully,

Norma J. Reynolds

Real Estate - Utilities Union Pacific Railroad 1400 Douglas St. STOP 1690 | Omaha, NE 68179 Phone: 402.544.8571 | Fax: 402.233.3249 | 🖂: njreynolds@up.com



BUILDING AMERICA

*** Effective January 1, 2019, the Application Fee for Wireline and Pipeline Crossing Applications will increase to \$755. Encroachment and Right of Entry Application Fees remained unchanged. ***

**

This email and any attachments may contain information that is confidential and/or privileged for the sole use of the intended recipient. Any use, review, disclosure, copying, distribution or reliance by others, and any forwarding of this email or its contents, without the express permission of the sender is strictly prohibited by law. If you are not the intended recipient, please contact the sender immediately, delete the e-mail and destroy all copies.

**

Tina Schlemme

From:	Melanie Eide <melanied80@hotmail.com></melanied80@hotmail.com>
Sent:	Tuesday, January 01, 2019 9:01 PM
То:	Tina Schlemme
Subject:	Radcliffe Friendly Fairways - Invoices for reseeding
Attachments:	Farmers invoice.pdf; Neubauer invoice.pdf; Zimco Invoice.pdf

Tina,

I have attached copies of the invoices for the chemicals, labor, equipment rental and the seed. These are for the rework that we did after the drainage project that went though the golf course. If you have any questions or need more information please let me know. My cell number is 515-291-1757. Would you please send a reply so I know you have received this message?

Thank you.

Melanie Eide Secretary - Treasurer Radcliffe Friendly Fairways

FARMERS COOPERATIVE ELEVATOR COMPANY

ŧ,

P.O. BOX 200 RADCLIFFE, IOWA 50230-0200 PHONE: (515) 899-2101

Sold To: RADCLIFFE FRIENDLY FAIRWAYS	Invoice: 0189083 Cust: 0025075
BOX 107 RADCLIFFE, IA 50230	Date: 11/02/18 Account: REGULAR Dist Type: Charge
Sald By: JEU	Entry: 0343213R EP Terms: DUE 15TH OF MONTH

QUANTITY	U/M	DESCRIPTION	PRICE	EXTENSION
5. 0000 1. 0000	GAL	TOMAHAWK 5 BULK CHEMICAL APPLIC. MINIMUM CHARGE	15.8000	79.00 100.00
	- - -		Ticket Tot	al: 179.00

TERMS: Your balance is due by the 15th of the month. A finance charge of 2% per month which is 24% annually will be applied to the remaining balance. Your cooperative appreciates your prompt payment.

Rec'd by

. .

Neulau 281715 DATE CUSTOMERIO ORDER NO. 100 1.10 NAME 50230 ADDRESS PAID OUT ana ON. ACCT. MDSE. RETD. CITY, STATE, ZIP CHARGE C.O.D. AMOUNT CASH SOLD BY PRICE 62 DESCRIPTION 00 QUAN. 20 ŶΧŚ 2 3 RO 00 4 50 5 D 6 20,00 7 8 9 Y) 10 15 11 12 01-11 KEEP THIS SLIP FOR REFERENCE RECEIVED BY A-4705 T-46528 A SHORE

ZIMCO SUPPLY CO.

PO Box 3656 Sioux City IA 51102 800-252-1604

Invoice

Customer No.: RAD100 Invoice No.: 124024

Bill To: Radcliffe Friendly Fairways PO Box 107 Radcliffe, IA 50230

Ship To: Radcliffe Friendly Fairways 26814 County Hwy S27 Radcliffe, IA 50230

Date		Ship Via	FOB.	Terms	
08/30/1	8		Origin	Net 30	
Purcha	se Order Number	Order Date	Sales Person	Our Or	der Number
,		08/30/18	Neal Thompson	a indening the of the second construction of the	and and a state of the state of
Required	Quantity Shipped B.O.	Item Number 👔	Description	Unit Price	Amount
1700	1700	ZIMCO II	50% Blue / 50% Rye Williams	2.20	3740.00
1	1	PINHI 10-120	Lapping compound 10 lb. 1	20 43.00	43.00
			Invoice subto Sales tax @ Sales tax @	6.00000%	3783.00 226.98 37.83
			Invoice total		4047.81

(1,1)

.

REMIT PAYMENT OFF INVOICE

ł

THANK YOU

ļ

REGULAR DRAINAGE MEETING

8/22/2018 - Minutes

1. Open Meeting

Hardin County Board of Supervisors Chairman, BJ Hoffman, opened the meeting. Also present was Supervisor, Lance Granzow; Josh Norem, Jeff Maakestad and Lee Wykle representing Radcliffe Friendly Fairways; Hardin County Engineer, Taylor Roll; Steve McDowell with McDowell & Sons via telephone; Lee Gallentine with Clapsaddle-Garber Associates (CGA); Drainage Clerk, Tina Schlemme. Absent: Renee McClellan.

2. Approve Agenda

Granzow moved, Hoffman seconded to approve the agenda as presented. All ayes. Motion carried.

3. Approve Minutes

Granzow moved, Hoffman seconded to approve the minutes of the August 8, 2018 regular drainage meeting and the August 8, 2018 DD 72 completion hearing. All ayes. Motion carried.

4. Approve Claims For Payment

Granzow moved, Hoffman seconded to approve the claims for payment with pay date of Friday, August 24, 2018. All ayes. Motion carried.

DD 22 ENG SVCS 6/16-7/21/18	Clapsaddle-Garber Assoc	\$4,072.50
DD 25 Legal Opinion Re RR	Davis, Brown, Koehn, Shors &	\$1,375.00
DD 34 WO 212 ENG SVCS TO 8/3/18	Clapsaddle-Garber Assoc	\$ 197.05
DD 41 WO 194 ENG SVCS 5/9-8/3/18	Clapsaddle-Garber Assoc	\$7,660.20
DD 52 WO 215 ENG SVCS INVESTIGATION TO 8/3/18	Clapsaddle-Garber Assoc	\$1,954.25
DD 55-3 LAT 9 WO 113 ENG SVCS 1/31-8/3/18	Clapsaddle-Garber Assoc	\$1,164.40
DD 55-3 LAT 9A WO 29 ENG SVCS 1/31-8/3/18	Clapsaddle-Garber Assoc	\$ 371.00
DD 55-3 LAT 9C WO 113 ENG SVCS 1/31-8/3/18	Clapsaddle-Garber Assoc	\$1,164.40
DD 56 WO 204 ENG SVCS 7/6-8/3/18	Clapsaddle-Garber Assoc	\$5,694.00
DD 72 CLAIM FOR DMGS 14	Steve Martin	\$2,229.37
DD 72 CLAIM FOR DMGS 16	Ryan Engle	\$ 304.80
DD 72 PUBLICATION COMPL HRG	Mid-America Publishing Corp	\$ 34.36
DD 72 WO 71 & 100 POSTAGE PROJECT 6833.0 & .1	Hardin County Auditor	\$ 53.46
DD 77 WO 193 ENG SVCS 4/6-8/3/18	Clapsaddle-Garber Assoc	\$7,283.25
DD 95 WO 162 ENG SVCS	Clapsaddle-Garber Assoc	\$1,700.85
DD 123 MAIN WO 17 CLAIM FOR DAMAGES 8	David Reifschneider	\$ 381.66
DD 131 WO 166 RECLASS SVCS TO 8/3/18	Clapsaddle-Garber Assoc	\$2,725.15
DD 148 INTAKE REPAIR SVCS TO 7/20/18	Clapsaddle-Garber Assoc	\$ 690.45
DD BIG 4 MAIN WRIGHT CO MAPPING	McClure Engineering Co	\$ 521.97

5. DD 143 - Discuss, With Possible Action, Golf Course Seeding

Golf course representatives stated that seeding was not done properly and weeds have taken over. The seeding was completed with an old drill with large gaps between rows. McDowell commented that he installed the seeding per the project specs and used more expensive seed than what was required. The seeding warranty was discussed in which the SUDAS spec states once the project is accepted, which is was at the completion hearing, then the seeding warranty is complete. The Trustees agreed the contractor was no longer responsible for seeding under the warranty. Hoffman moved for the golf course to seed the area themselves and submit receipts for payment for seed, potential equipment rental and any contracted labor. Motion died for lack a second. Granzow stated he wanted to protect the district and not allow for the possibility to contract the entire project. Hoffman moved, Granzow seconded for the golf course to seed the area themselves for payment for seed, potential equipment rental and any contracted labor. Motion carried.

6. DD 55-3 Lat 9 - Approve Work Order Request #224

Granzow moved, Hoffman seconded to approve Work Order Request #224 for an outlet problem and water draining from outside district boundaries. CGA is to investigate and report back. All ayes. Motion carried.

 DD 55-3 Lat 12 - Discuss, With Possible Action, Project Status Granzow moved, Hoffman seconded for Schlemme to contact Attorney, Mike Richards, to obtain legal opinion regarding the current project with tree roots under the railroad. All ayes. Motion carried.

- Discuss, With Possible Action, Engineering Rates Granzow moved, Hoffman seconded to table any action until the next regular drainage meeting. All ayes. Motion carried.
- 9. Other Business None.
- 10. Adjourn Meeting

Granzow moved, Hoffman seconded to adjourn the meeting. All ayes. Motion carried.